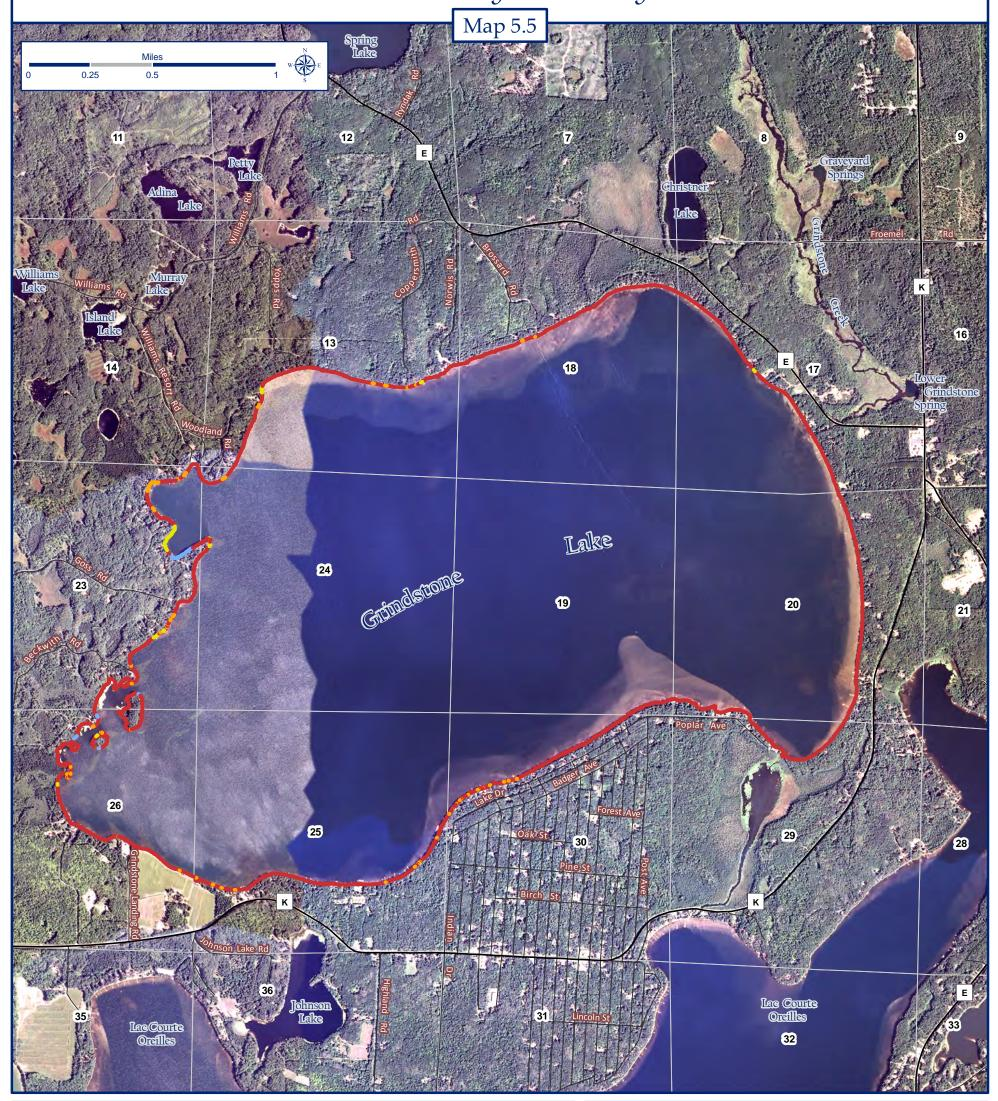

## Coarse Woody Habitat

Grindstone Lake, Sawyer County, Wisconsin



## **Coarse Woody Habitat and Statistics**



— Municipal Road

County Trunk Highway

35 Section Boundaries


Total shoreline for Grindstone Lake equals 12.46 miles

## **Data Sources**

Coarse woody habitat field inventories conducted by citizen volunteers of the Grindstone Lake area in conjunction with the UW-Stevens Point GIS Center, Summer 2010. The inventory was conducted by boat in the littoral zone of Grindstone Lake. Attributes, indicating the density of woody habitat along the shoreline, were affixed to the Grindstone Lake shoreline denoted on large hardcopy maps. Hardcopy maps were scanned, georeferenced to the Sawyer County Coordinate System and digitized to the Grindstone Lake shoreline geodatabase. Jon Galloy and Michael Broton, from UW-Stevens Point GIS Center scanned, georeferenced and digitized the coarse woody habitat.

Map Created by Jon Galloy & Michael Broton – Version 12/28/2010

Funding by Wisconsin Department of Natural Resources Lake Planning Grant Program





Sponsored by the Grindstone Lake Association