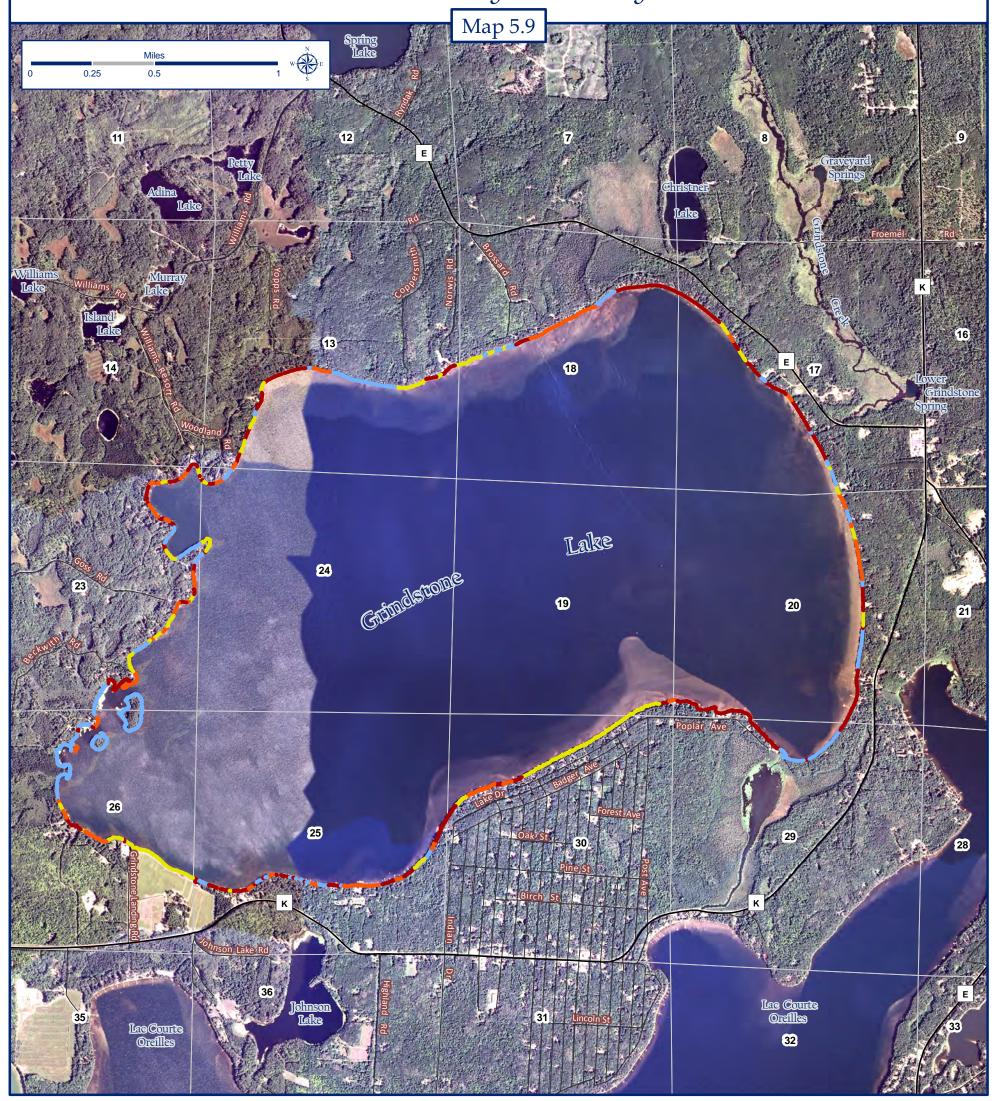

Shoreline Aesthetic Condition

Grindstone Lake, Sawyer County, Wisconsin



Shoreline Condition and Statistics



---- Municipal Road

─**I** County Trunk Highway

35 Section Boundaries


Total shoreline for Grindstone Lake equals 12.46 miles

Data Sources

Shoreline aesthetic condition field inventories conducted by citizen volunteers from the Grindstone Lake area in conjunction with the UW-Stevens Point GIS Center, Summer 2010. Areas observed by boat from the littoral zone of Grindstone Lake were classified as follows: Natural - no visible structures or disturbance of riparian vegetation. Slightly Modified - structures slightly visible and riparian vegetation slightly modified. Moderately Modified - structures somewhat hidden and/or riparian vegetation moderately modified. Highly Modified - structures prominent and/or riparian vegetation highly modified. These categories serve as an indicator of natural scenic beauty.

Map Created by Jon Galloy & Michael Broton -- Version 12/22/2010

Funding by Wisconsin Department of Natural Resources Lake Planning Grant Program





Sponsored by the Grindstone Lake Association